AGENDA SUPPLEMENT (1)

Meeting: Eastern Area Planning Committee

Place: Wessex Room - The Corn Exchange, Market Place, Devizes, SN10 1HS

Date: Thursday 24 March 2022

Time: 3.00 pm

The Agenda for the above meeting was published on 16 March 2022. Additional documents are now available and are attached to this Agenda Supplement.

Please direct any enquiries on this Agenda to Stuart Figini, of Democratic Services, County Hall, Bythesea Road, Trowbridge, direct line 01225 718221 or email <u>stuart.figini@wiltshire.gov.uk</u>

Press enquiries to Communications on direct lines (01225)713114/713115.

This Agenda and all the documents referred to within it are available on the Council's website at <u>www.wiltshire.gov.uk</u>

7 Planning Applications (Pages 3 - 34)

Presentation slides for the meeting.

DATE OF PUBLICATION: 23 March 2022

This page is intentionally left blank



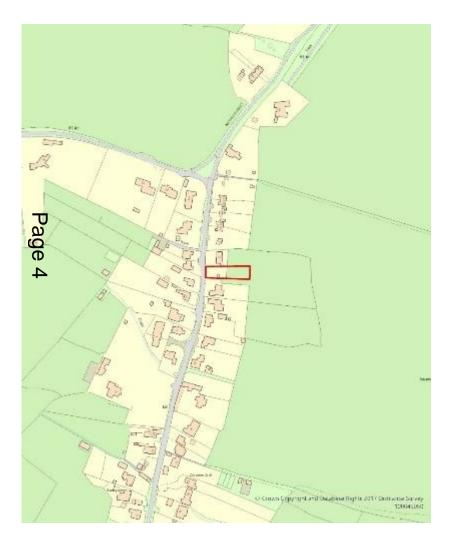
Eastern Area Planning Committee

24th March 2022

7a) PL/2021/11715 (Plot 1) 72 West Winds, Netherstreet, Bromham, SN15 2DP

Demolition of bungalow and replacement with 1 detached dwelling and associated works to include change of use of land to form extended residential curtilage.

Recommendation: Approve with conditions





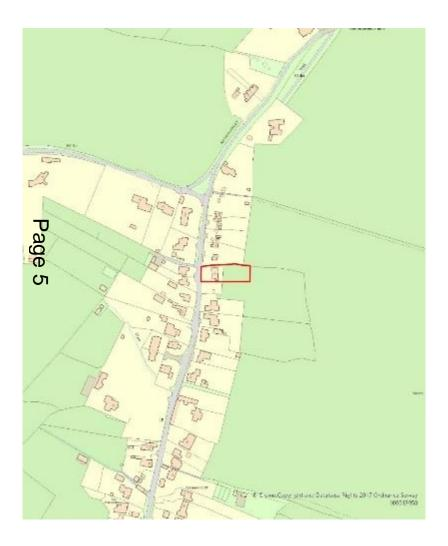
Site Location Plan

Aerial Photography

7b) PL/2021/11714 (Plot 2) 72 West Winds, Netherstreet, Bromham, SN15 2DP

Demolition of bungalow and replacement with 1 detached dwelling and associated works to include change of use of land to form extended residential curtilage.


Recommendation: Approve with conditions





Site Location Plan

Aerial Photography



2021 AERIAL VIEW © GOOGLE



EXISTING BUNGALOW – FRONT ELEVATION



STREET SCENE FACING SOUTH



STREET VIEW FACING NORTH



NEIGHBOURING PAIR OF PROPERTIES TO THE SOUTH – 70 & 68



OPPOSITE PAIR OF PROPERTIES – 101 & 103



REAR PANORAMA FROM PUBLIC FOOTPATH



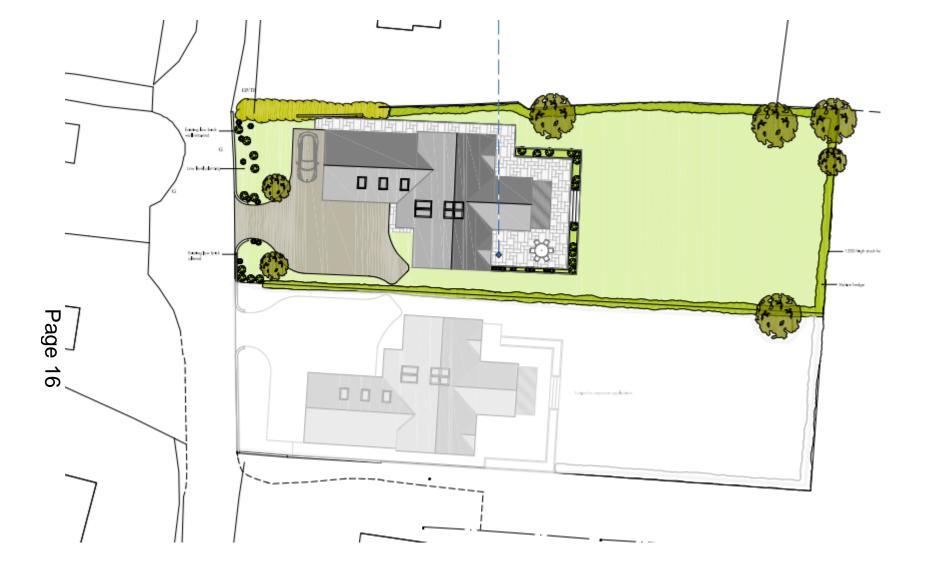
PLOT 1 - LOCATION PLAN



PLOT 2 - LOCATION PLAN

PLOT 1 – PROPOSED SITE PLAN

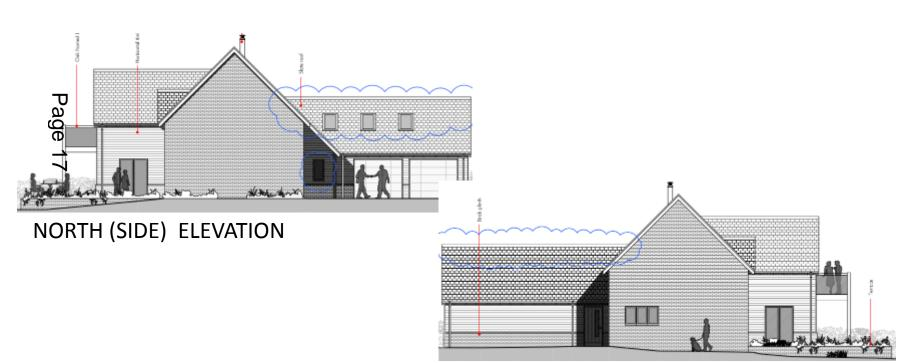




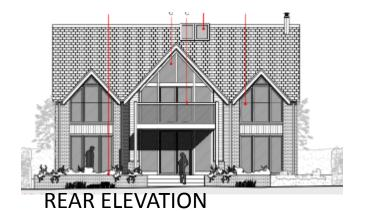
PLOT 2 – PROPOSED SITE PLAN

PROPOSED ELEVATIONS – PLOT 1

SOUTH (SIDE) ELEVATION








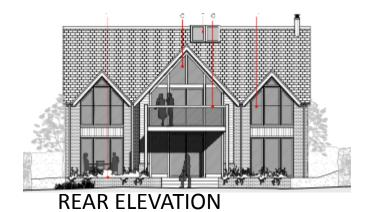
PROPOSED ELEVATIONS – PLOT 2

SOUTH (SIDE) ELEVATION











PLOT 1 STREET ELEVATION



PLOT 2 STREET ELEVATION

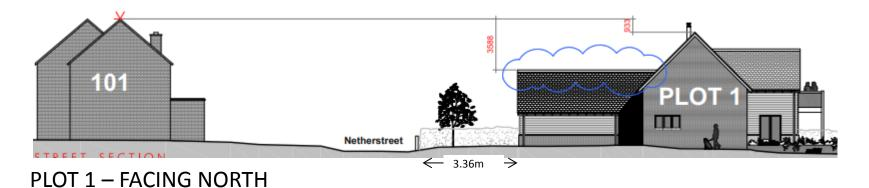


PLOT 1 & PLOT 2 – COMBINED STREET ELEVATIONS

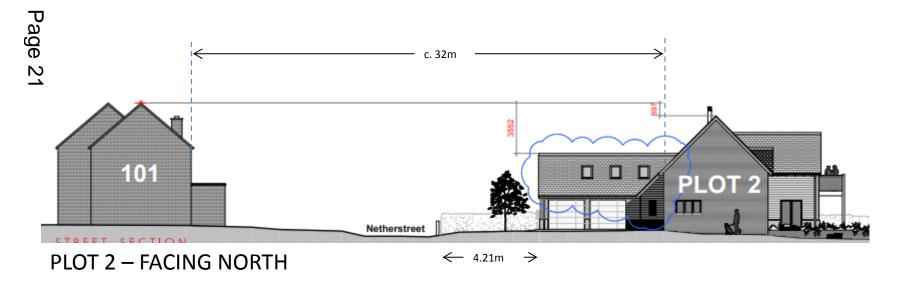
STREET ELEVATIONS



COMBINED SITE PLANS – PLOTS 1 & 2



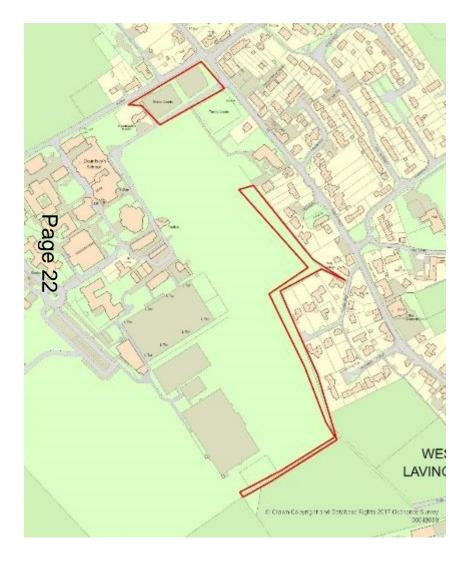




CROSS SECTIONS ACROSS NETHERSTREET

7c) PL/2021/09496 Land at Dauntsey's School, West Lavington

Development of a coach, mini-bus and taxi drop-off / pick up area and associated infrastructure. **Recommendation: Approve with conditions**





Aerial Photography

Site Location Plan



View of site looking west from Dauntseys School drive

© Google



View from Cheverell Road looking East towards the site © Google



View from Cheverell Road at entrance to WLAV12 © Google



View of site looking north from Dauntseys School drive

© Google

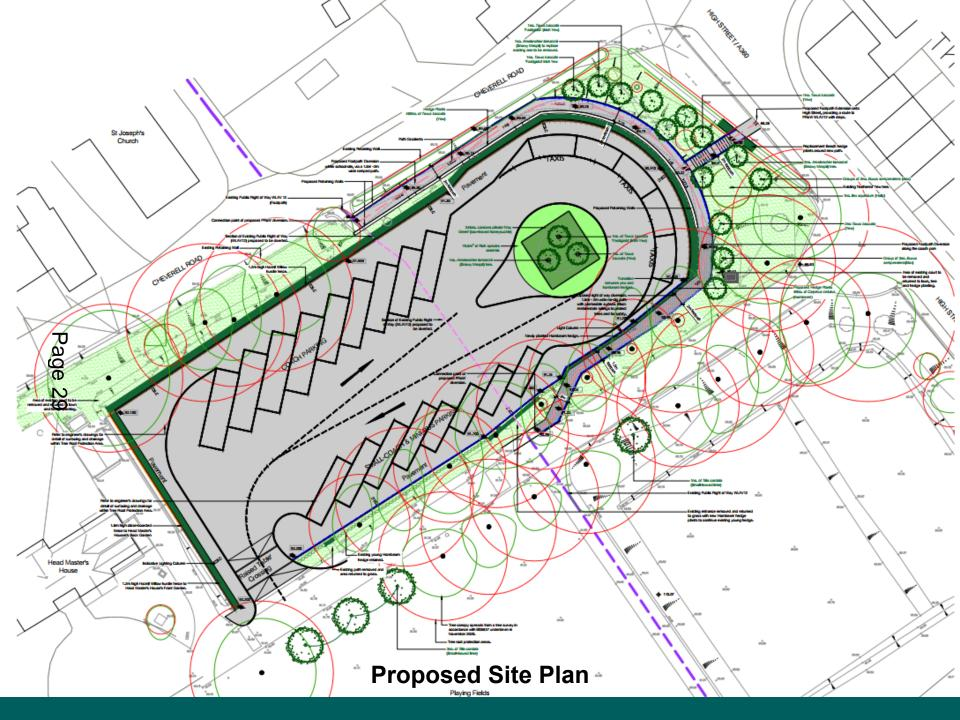


View from High Street looking south towards the application site © Google

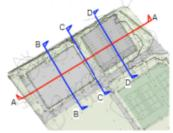


View from High Street looking west towards application site ©





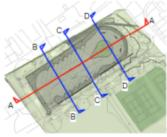




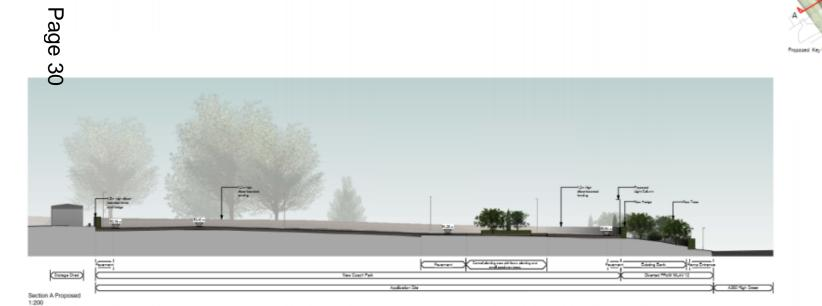


A360 Fligh Small

Cristing Dar



Proposed Key Plan (N.T.S.)



Carding Print Huster

(Surage Sheet)

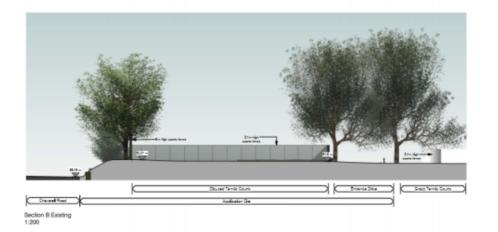
Section A Existing 1:200

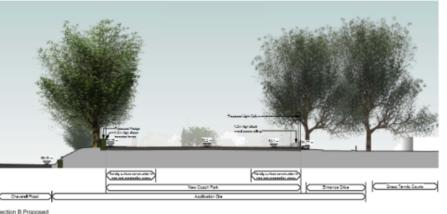
Several Tarris Court



-		(Included	-			
200	8	22	00.	Д		
	-			•		
	84.018	•				
MDA 3	PLAN	ING M	OF MARK	N		_
NOA 3	PLAN	NING INF	CRAATIC Land	N 3=	inter	

Proposed Section A-A

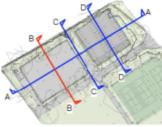




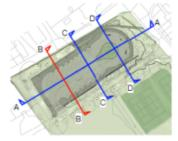
Section B Proposed 1:200

Proposed Section B-B

Enclared Specific Test (T) Enclared State (T)



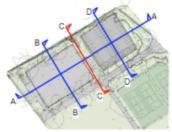
Existing Key Plan (N.T.S.)



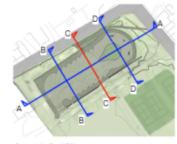
Proposed Key Flan (N.T.S.)





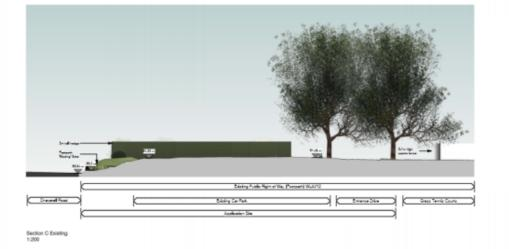


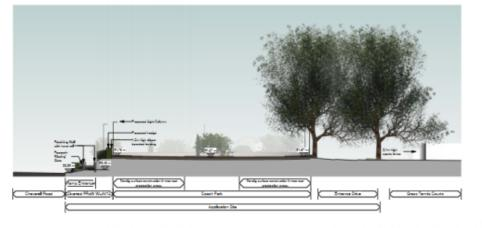
Existing Key Plan (N.T.S.)



Proposed Key Plan (N.T.C.)








Section C Proposed 1:200

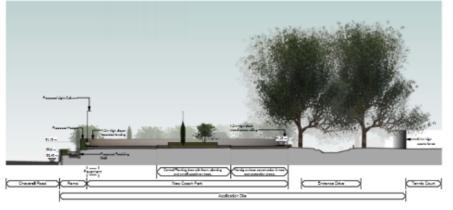
Proposed Section C-C





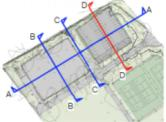


Section D Existing 1:200

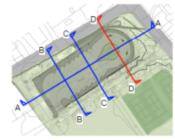


Section D Proposed 1:200





Existing Key Flan (N.T.S.)



Proposed Key Plan (N.T.S.)



Proposed Section D-D

Page 33



Eastern Area Planning Committee

24th March 2022